Note



B&Q Cricklewood Cllr Young's Proof of Evidence Paragraph 8.6 – Local Plan Policy DM15

22ND FEBRUARY 2023

- 1.1 Cllr Young's Proof of Evidence Paragraph 8.6 refers to Local Plan DM15 public open space requirements (CDF.04) in respect of the site being in an area deficient in open space.
- 1.2 Map 10 of the Core Strategy 2012 (CDF.03) defines open space deficiency and areas within 400m of a local park and is enclosed below at Figure 1.

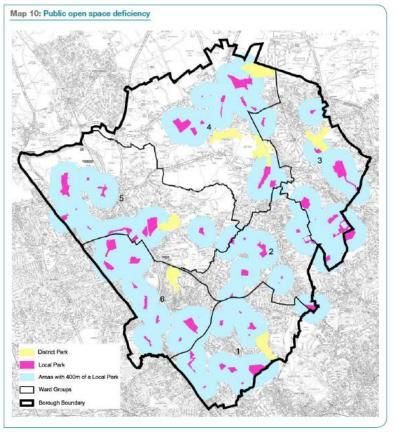


Figure 1: Map 10 of the Core Strategy (CDF.03)

- **1.3** The closest open space shown on the plan is Millennium Park, Claremont Road.
- 1.4 Millennium Park, Claremont Road's relationship to the application site is shown below at Figure 2 below. The resolution of Map 10 when the zoom in function is used is poor.



Note continued

Figure 2: Map 10 of the Core Strategy (CDF.03)



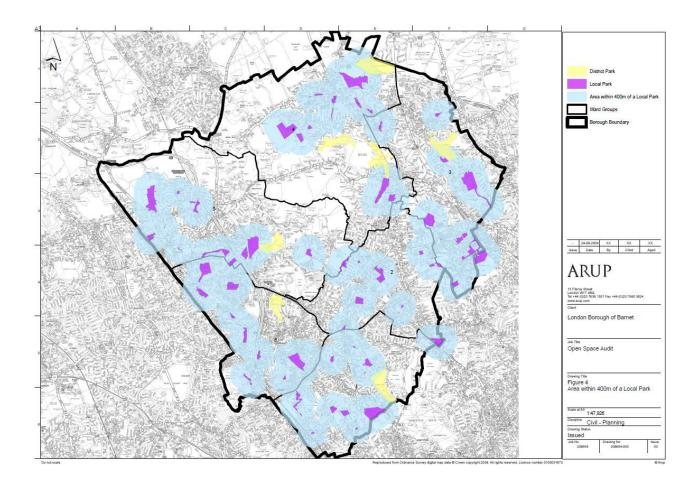
- 1.5 We understand that Map 10 is derived from the evidence base to the local plan, document London Borough of Barnet Open Space, Sports and Recreational Facilities Assessment Final Report (2009)¹. This document is available on the Council's website https://www.barnet.gov.uk/planning-conservation-and-building-control-old/planningpolicies/local-plan-old/ldf-evidence-and-3.
- 1.6 Appendix D, D1 Quantity Assessment Results Table D1.1 defines Claremont Road Millennium Park as a local park of 0.44ha.
- 1.7 The Assessment contains Figure 4 at a far higher resolution than Map 10 of the Core Strategy to illustrate a distance of 400m from Claremont Road Millennium Park.

Figure 3 - London Borough of Barnet Open Space, Sports and Recreational Facilities Assessment Final Report Figure 4

¹ This document will become an Inquiry Document.

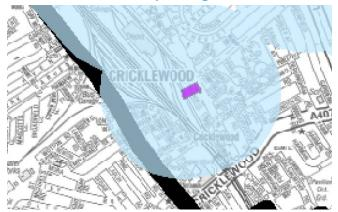


Note continued



1.8 We enclose Figure 4 below, taken from the Assessment, with a zoom in function.

Figure 4 - London Borough of Barnet Open Space, Sports and Recreational Facilities Assessment Final Report Figure 4 - Zoom



1.9 To assist the Inspector we enclose Figure 4 with a zoom in function, and the application site boundary 20/3564/OUT.

Note continued



Figure 5 - London Borough of Barnet Open Space, Sports and Recreational Facilities Assessment Final Report Figure 4 – with planning application boundary 20/3564/OUT

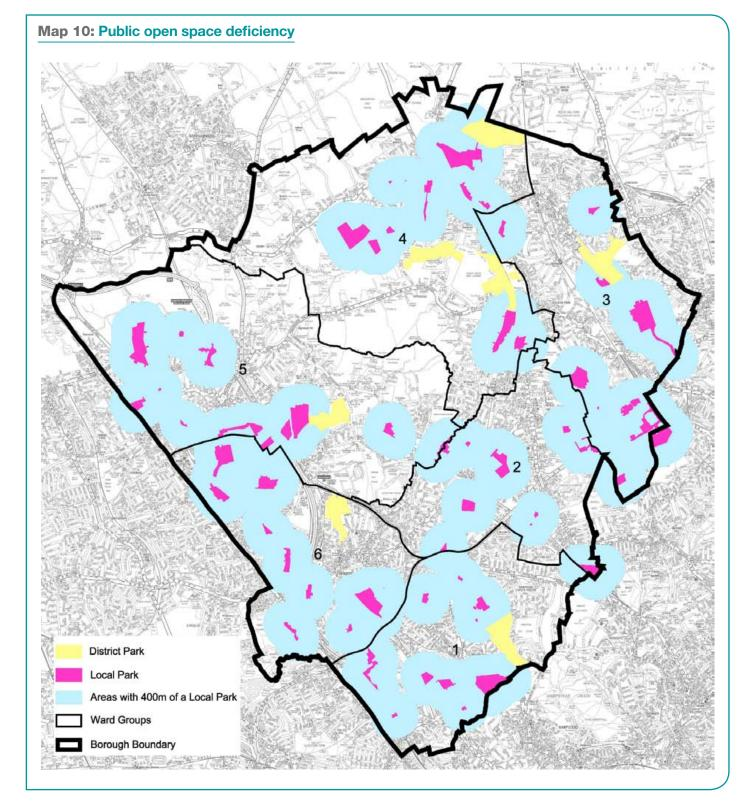
1.10 To assist the Inspector, we enclose Figure 4, taken from the Assessment, with the application boundary identified, and the 400m distance from Claremont Road Millennium Park Local Park.

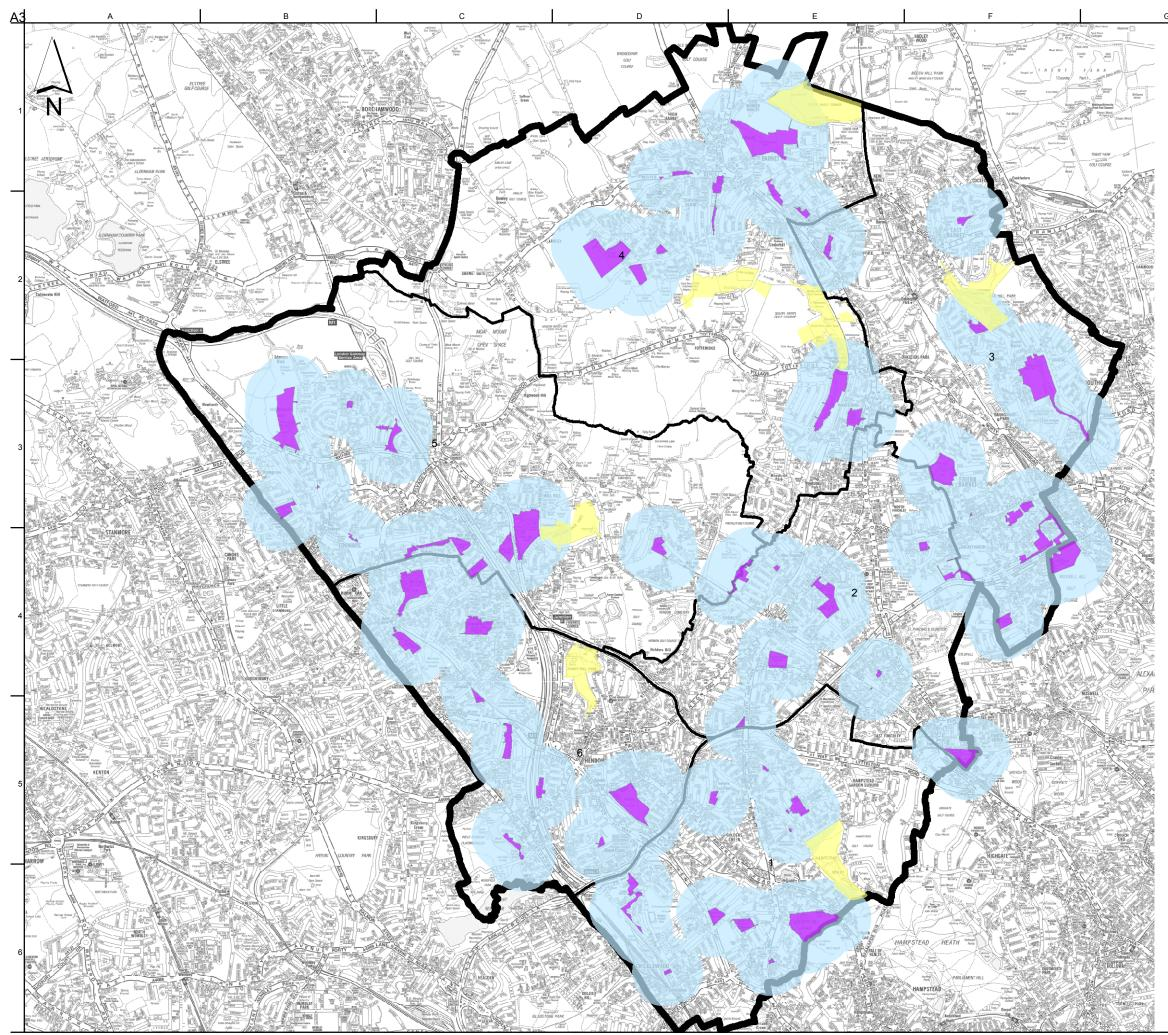
B&Q SITE OVERLAY Map 4 Barnet Open Space, Sports and Recreational Facilities Assessment



storaph and map querlay as best at the time

- **12.2.5** On the basis of the Assessment Policy DM15 – Green Belt and Open Spaces sets out local space standards for public parks, children's play facilities, outdoor sports provision, and natural and semi-natural green space (including Metropolitan Open Land). In applying these standards it is recognised that open spaces are multi-functional and any one space may fulfil a range of purposes.
- **12.2.6** The Assessment highlights opportunities for improving the quantity and quality of open spaces in Barnet, including better linkages in order to provide a more integrated and coherent network of open space. Further guidance in ensuring improvements to the network of open spaces is provided within the SPD on Green Infrastructure.





Do not scale

Reproduced from Ordnance Survey digital map data © Crown copyright 2008. All rights reserved. Licence number 0100031673

	Distri	ct Park			
	Local	l Park			
	Area within 400m of a Local Park				
			0m of a Lo	ocal Park	
	Ward	l Groups			
	Boro	ugh Bour	idary		
	08-2009 Date	XX	XX Chkd	XX Appd	
AR	lU	Р			
	⁻ 4BQ) 7636 15	31 Fax +44	(0)20 7580 39	24	
www.arup.co					
Client	Boro	ugh of E	Barnet		
Client			3arnet		
Client London Job Title Open S Drawing Title Figure 4	pace	Audit	Barnet	Park	
Client London Job Title Open S Drawing Title Figure 4 Area wit Scale at A3	pace	Audit 00m of		Park	
Client London Job Title Open S Drawing Title Figure 4 Area wir Scale at A3	pace - 1 thin 4 1:47,92	Audit 00m of	a Local I	Park	
Client London Job Title Open S Drawing Title Figure 4 Area wir Scale at A3	pace . 4 thin 4 <u>1:47,92</u> Civil -	Audit 00m of	a Local I	Park	

B&Q SITE OVERLAY

Map 4 Barnet Open Space, Sports and Recreational Facilities Assessment

B&Q Site

